


| | Title Page Title of Document/ Set of Documents Index/Contents | |
|------------|---|--|
| Page 3 | Girls Hostel UG | |
| Page 4 | Boys Hostel UG | |
| Page 5 | Intern Hostel | |
| Page 6 | PG Hostel | |
| Page 7 | MJPJAY, PMJAY Office Dr. PDMMC, Amravati | |
| Page 8 | BPL Office Dr. PDMMC, Amravati | |
| Page 9 | Swasth Seva Yojana | |
| Page 10-14 | Medical Health Checkup Camp | |
| Page 15 | Mobile Mammography | |
| Page 16-17 | Ambulance | |
| Page 18-20 | Shree Shivaji Medical Store | |
| Page 21-22 | Pradhan Mantri Jan Aushadhi Kendra | |
| Page 23 | Blood Bank Dr. PDMMC, Amravati | |
| Page 24-26 | MRI/ CT-Scan | |
| Page 27 | X-ray Section | |
| Page 28 | Sonography | |
| Page 29 | Colour Doppler | |
| Page 30-32 | EEG & TMT | |
| Page 33 | PFT- DLCO Machine | |
| Page 34 | 2D- Echo Machine | |
| Page 35-37 | Comprehensive Lactation Management Centre (Milk Bank) | |
| Page 38 | Dietician | |
| Page 39 | Diet Counselling | |
| Page 40 | Casualty | |
| Page 41 | Help Desk | |
| Page 42-43 | Emergency Ward | |
| Page 44-45 | Casualty I.C. U | |
| Page 46-47 | Pediatrics and Obstratic & Gynaecology ward | |
| Page 48 | Ophthalmology Ward | |
| Page 49-50 | Surgery Ward | |
| Page 51-52 | Burn Ward | |
| | | |

| Page 53 | OPD Complex |
|--------------|---|
| Page 54 | OPD Waiting Area |
| Page 55 | OPD Registration Counter |
| Page 56 | Obstetrics & Gynaecology OPD |
| Page 57 | Medicine OPD |
| Page 58 | ENT OPD |
| Page 59 | Ophthalmology OPD |
| Page 60 | NICU: - Neonatal Intensive Care Unit |
| Page 61 | PICU |
| Page 62-63 | MICU |
| Page 64-65 | ICU |
| Page 66-67 | ICCU |
| Page 68-69 | IRCU |
| Page 70-71 | SICU |
| Page 72-75 | Operation Theatre Complex-1 |
| Page 76-78 | Eye OT 1&2 |
| Page 79-80 | Obstetric & Genecology OT |
| Page 81 | Operation Theatre Complex-2 |
| Page 82-83 | Urosurgery and Laparoscopy OT |
| Page 84-85 | Cath Lab |
| Page 86-88 | CVTS OT/ Neuro OT |
| Page 89-90 | Physiotherapy |
| Page 91-92 | Toilets- Dr. PDMMC, Amravati |
| Page 93 | Toilets for Disabled, Dr. PDMMC, Amravati |
| Page 94-95 | Canteen Dr. PDMMC, Amravati |
| Page 96 | Canteen- Doctor Room Dr. PDMMC, Amravati |
| Page 97 | Indian Bank |
| Page 98 | ATM – Indian Bank |
| Page 99-100 | Ramp |
| Page 101 | Lift |
| Page 102-103 | Tactile Foot Path & Reception, E-Auto |
| Page 104 | Roads in the Campus |
| Page 105-107 | Signages in Dr. PDMMC, Amravati |
| Page 108-109 | Greenery in Campus Dr. PDMMC, Amravati |
| Page 110 | Medicinal Plants in Herbal Garden Dr. PDMMC, Amravati |
| Page 111 | Generators in the Campus (Alternat Source of Energy) |
| Page 112 | Power Station in the Campus |
| Page 113 | Solar Plant |
| Page 114 | STP Plant |
| Page 115 | Water Purifier |
| Page 116 | Water dispensing Kiosk |
| Page 117 | Oxygen Plant |
| Page 118 | Palliative Care Center |
| Page 119 | Rain water Harvesting |
| Page 120-122 | Shivaji Auditorium Dr. PDMMC, Amravati. |
| Page 123 | Biogas Plant |
| Page 123 | Guest House |

<mark>Girls Hostel UG</mark>




<mark>Boys Hostel UG</mark>



<mark>Intern Hostel</mark>





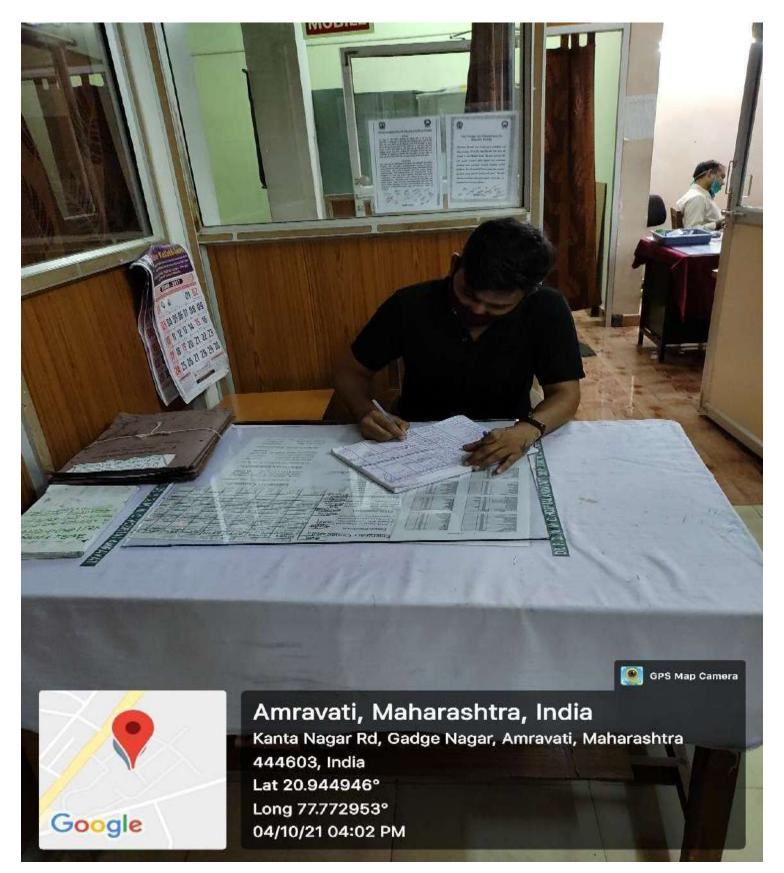


<u>Medical Facilities: -</u>

MJPJAY, PMJAY Office Dr. PDMMC, Amravati




BPL Office Dr. PDMMC, Amravati



<u>Swasth Seva Yojana</u>

Google



24/06/23 09:23 AM GMT +05:30

Medical Health Checkup Camp



<u>Medical Health Checkup Camp</u>



<u>Medical Health Checkup Camp</u>

Pierce Pierce Annavati, At4900, MH, India Lorshi, Amravati, At4900, Amravati

Medical Health Checkup Camp



<u>Medical Health Checkup Camp</u>



<u>Mobile Mammography</u>



Ambulance



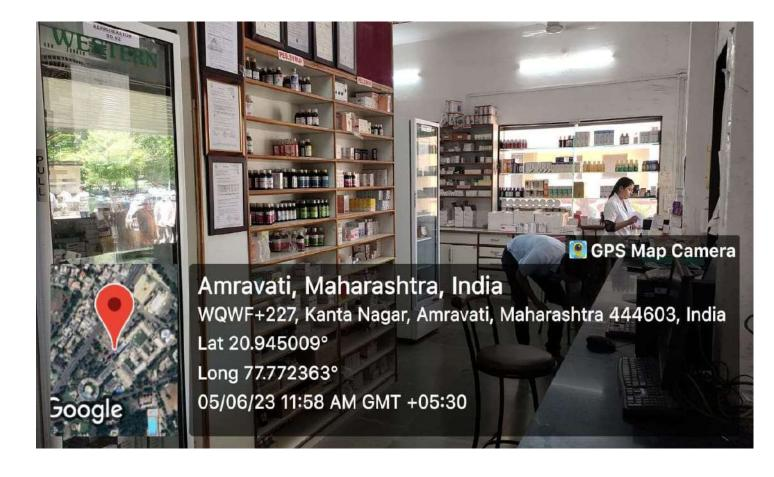
Ambulance



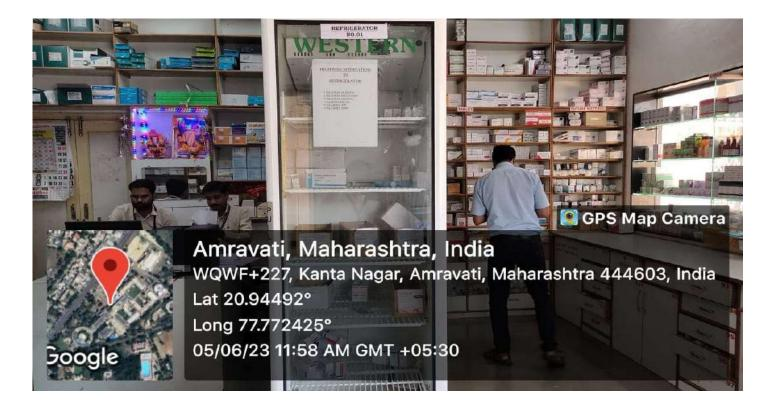
Shree Shivaji Medical Store



<u>Shree Shivaji Medical Store</u>



<u>Shree Shivaji Medical Store</u>



<mark>Pradhan Mantri Jan Aushadhi Kendra</mark>



<mark>Pradhan Mantri Jan Aushadhi Kendra</mark>

nn

189 10

10

1111

Goog



.) 20

8

Blood Bank Dr. PDMMC, Amravati




MRI/ CT- Scan





5

🖪 GPS Map Camera




Amravati, Maharashtra, India WQVF+7Q6, Paranjpe Colony, Amravati, Maharashtra 444603, India Lat 20.94324° Long 77.774472° 14/06/23 12:40 PM GMT +05:30

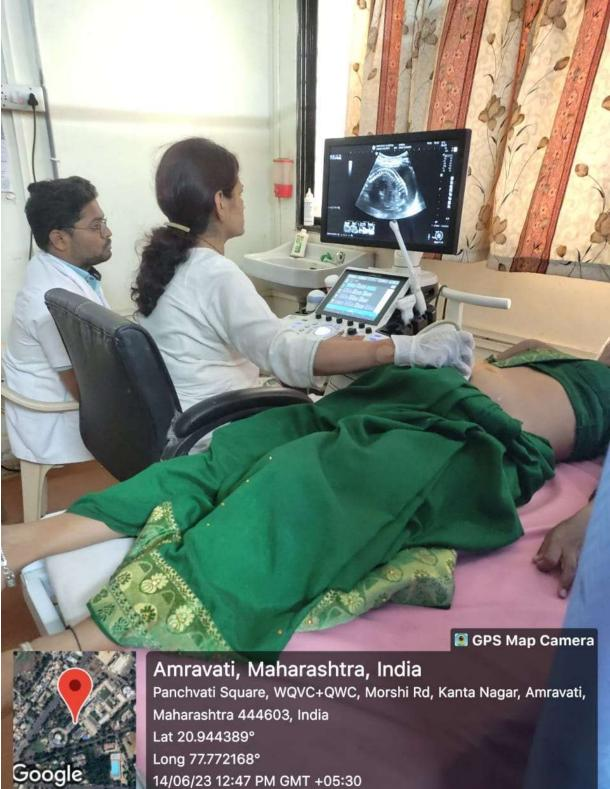




X-ray Section



Sonography



14/06/23 12:47 PM GMT +05:30


Color Doppler



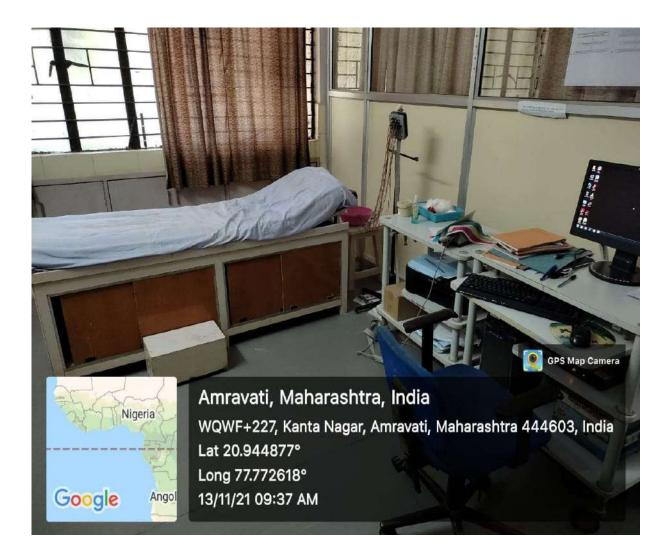


Amravati, Maharashtra, India Panchvati Square, WQVC+QWC, Morshi Rd, Kanta Nagar, Amravati, Maharashtra 444603, India Lat 20.944389° Long 77.772168° 14/06/23 12:47 PM GMT +05:30


<mark>EEG & TMT</mark>







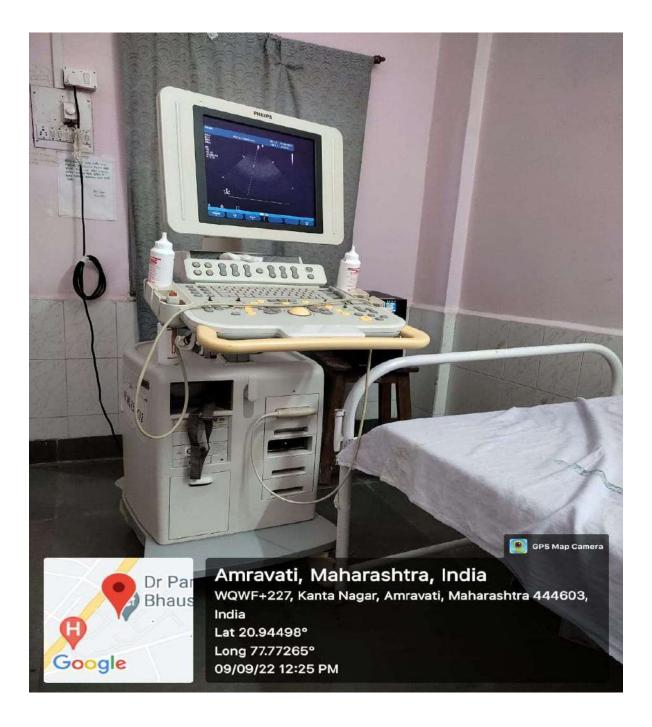




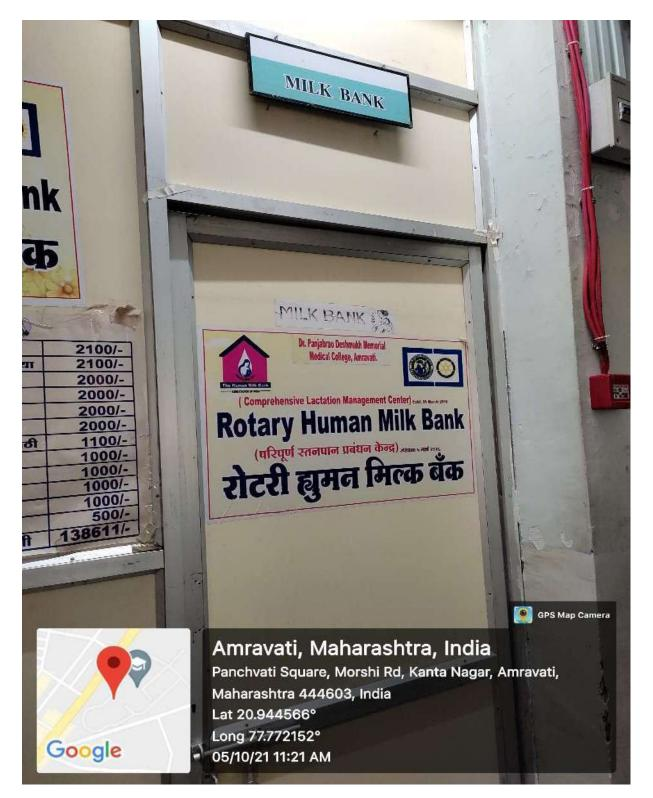
PFT- DLCO Machine



2D- Echo Machine




Comprehensive Lactation Management Center(Milk Bank)






1.11.

💽 GPS Map Camera



Amravati, Maharashtra, India Panchvati Square, WQVC+QVX, Morshi Rd, Kanta Nagar, Amravati, Maharashtra 444603, India Lat 20.944537° Long 77.772238° 09/09/22 11:17 AM GMT +05:30

Milk Bank



<mark>Dietician</mark>



Amravati, Maharashtra, India WQVC+GFX, Kanta Nagar, Amravati, Maharashtra 444603, India Lat 20.943988° Long 77.771256° 18/03/23 11:11 AM GMT +05:30

📓 GPS Map Camera

GOO

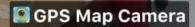
. 3


(अन्न च घोषणशास) आहार तज्ञ

एस.ए.स.सी., पीएच.डी.

3000

Diet Counseling





Amravati, Maharashtra, India WQVC+JH7, Gadge Nagar, Amravati, Maharashtra 444603, India Lat 20.943849° Long 77.771741° 18/03/23 11:12 AM GMT +05:30

Casualty













Amravati, Maharashtra, India WQVC+VWC, Kanta Nagar, Amravati, Maharashtra 444603, India Lat 20.944738° Long 77.77245° 05/06/23 11:52 AM GMT +05:30

Emergency Ward



I.C.U.





200gle

Amravati, Maharashtra, India WQVC+VWC, Kanta Nagar, Amravati, Maharashtra 444603, India Lat 20.944738° Long 77.77245° 05/06/23 11:51 AM GMT +05:30

0 0 0

🔋 GPS Map Camera

Pediatrics and Obstratic & Gynaecology ward



Pediatrics and Obstratic & Gynaecology ward



<mark>Ophthalmology Ward</mark>




Surgery Ward



Surgery Ward



<mark>Burns Ward</mark>








n The

Amravati, Maharashtra, India WQVC+VWC, Kanta Nagar, Amravati, Maharashtra 444603, India Lat 20.944807° Long 77.772437° 16/06/23 10:36 AM GMT +05:30

OPD Complex



OPD Waiting Area

Google

Amravati, Maharashtra, India WQVC+JH7, Gadge Nagar, Amravati, Maharashtra 444603, India Lat 20.94386° Long 77.771481° 16/06/23 10:46 AM GMT +05:30

🔋 GPS Map Camera

BLOOD BANK

OPD Registration Counter



• बाह्यरूग्ण नोंदणी विभाग •

1 275



Obstetrics & Gyneacology OPD



Medicine OPD



<mark>ENT OPD</mark>

🛤 GPS Map Camera

aund age a r

12/



Amravati, Maharashtra, India WQVC+JH7, Gadge Nagar, Amravati, Maharashtra 444603, India Lat 20.943735° Long 77.771578° 19/06/23 10:46 AM GMT +05:30

बाह्य रूग्ण विभाग

A DE LA DE L

Ophthalmology OPD



NICU:- Neonatal Intensive Care Unit





Google

GPS Map Camera

Amravati, Maharashtra, India WQVC+VWC, Kanta Nagar, Amravati, Maharashtra 444603, India Lat 20.9446° Long 77.772184° 31/01/23 01:31 PM GMT +05:30







300gle

🔋 GPS Map Camera

Amravati, Maharashtra, India WQXF+42C, Gadge Nagar, Amravati, Maharashtra 444604, India Lat 20.947808° Long 77.772922° 05/06/23 11:13 AM GMT +05:30



Google

Amravati, Maharashtra, India WQVC+VWC, Kanta Nagar, Amravati, Maharashtra 444603, India Lat 20.944754° Long 77.772469° 16/06/23 10:28 AM GMT +05:30

🛯 GPS Map Camera

C

2








Amravati, Maharashtra, India WQWF+227, Kanta Nagar, Amravati, Maharashtra 444603, India Lat 20.944904° Long 77.772452° 16/06/23 10:24 AM GMT +05:30







Google



Lat 20.94477° Long 77.772465° 16/06/23 10:30 AM GMT +05:30











📓 GPS Map Camera







Joogle

Amravati, Maharashtra, India WQVC+VWC, Kanta Nagar, Amravati, Maharashtra 444603, India Lat 20.944659° Long 77.772497° 05/06/23 11:06 AM GMT +05:30

Operation Theater-1


Dr.Panjabrao Deshmukh Memorial Medical College Amt. Complex-I OPERATION THEATRE

📓 GPS Map Camera



Amravati, Maharashtra, India WQWF+227, Kanta Nagar, Amravati, Maharashtra 444603, India Lat 20.945011° Long 77.772733° 05/06/23 11:31 AM GMT +05:30

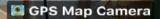
Operation Theater I




Amravati, Maharashtra, India WQWF+44R, Kanta Nagar, Amravati, Maharashtra 444603, India Lat 20.945209° Long 77.772882° 16/06/23 10:15 AM GMT +05:30

GPS Map Camera

Operation Theater






Amravati, Maharashtra, India WQWF+44R, Kanta Nagar, Amravati, Maharashtra 444603, India Lat 20.945208° Long 77.772903°

16/06/23 10:15 AM GMT +05:30

Operation Theater

GPS Map Camera



Amravati, Maharashtra, India WQWF+44R, Kanta Nagar, Amravati, Maharashtra 444603, India Lat 20.945208° Long 77.772903° 16/06/23 10:16 AM GMT +05:30

3

<mark>EYE OT</mark>-I



<mark>EYE OT -II</mark>



<mark>EYE OT -II</mark>

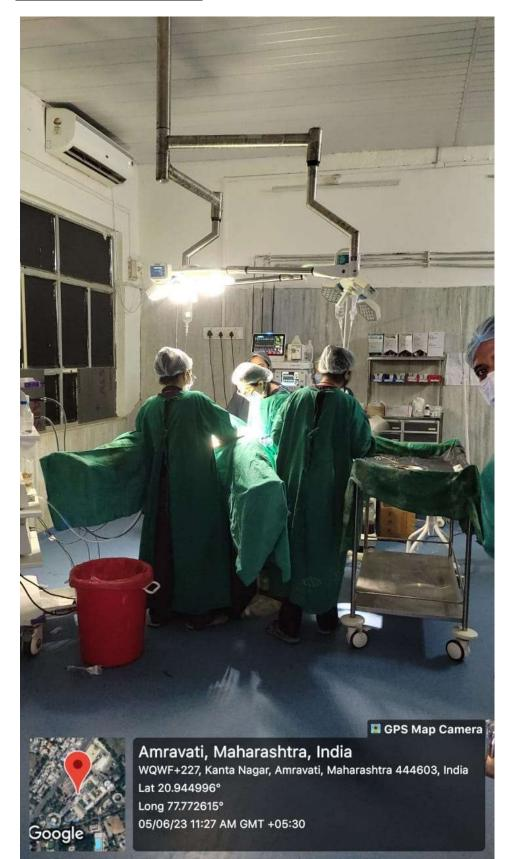
🖬 GPS Map Camera



N

Amravati, Maharashtra, India WQWF+44R, Kanta Nagar, Amravati, Maharashtra 444603, India Lat 20.945222° Long 77.773145° 05/06/23 11:36 AM GMT +05:30

Obstetric & Genecology OT



Obstetric & Genecology OT



Amravati, Maharashtra, India WQWF+44R, Kanta Nagar, Amravati, Maharashtra 444603, India Lat 20.945458° Long 77.772919° 16/06/23 10:05 AM GMT +05:30

📓 GPS Map Camera


Operation Theatre -2





Amravati, Maharashtra, India WQWF+44R, Kanta Nagar, Amravati, Maharashtra 444603, India Lat 20.945268° Long 77.773086° 16/06/23 10:07 AM GMT +05:30

Urosurgery and Laproscopy OT



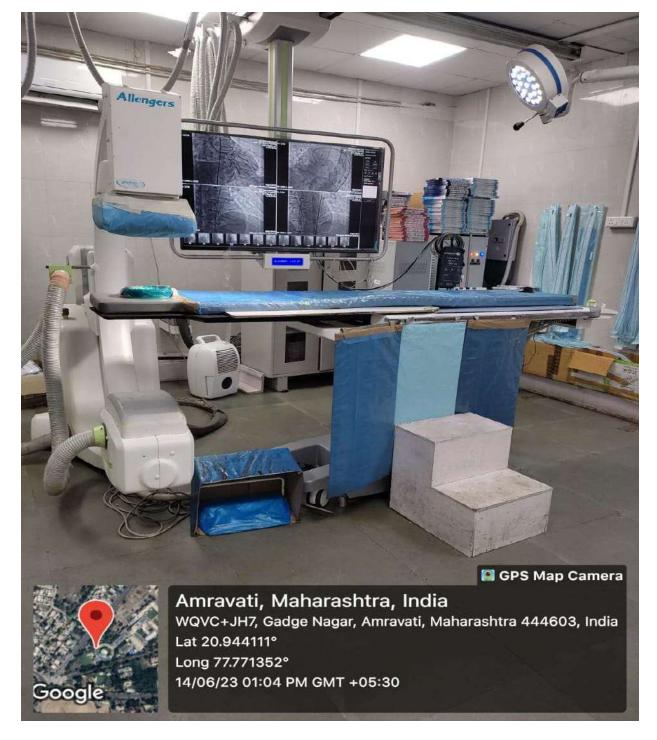
Laproscopy OT



<mark>Cath Lab</mark>




<mark>Cath Lab</mark>



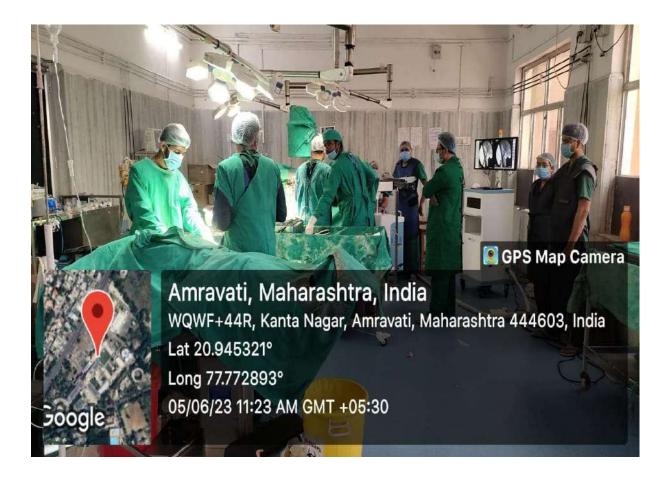
CVTS OT



CVTS / Neuro OT



<u>CVTS / Neuro OT</u>




Physiotherapy



Physiotherapy



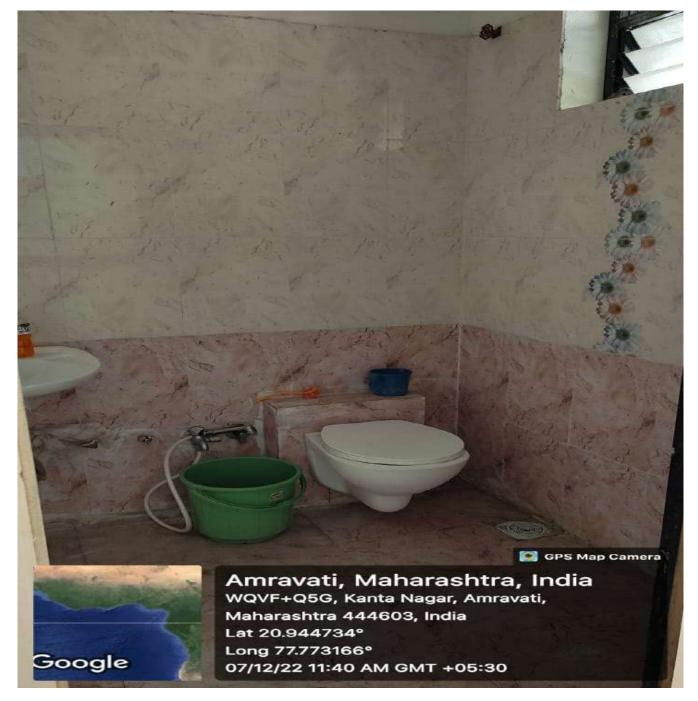
Toilets-Dr. PDMMC, Amravati





Amravati, Maharashtra, India WQWF+4GW, Kanta Nagar, Amravati, Maharashtra 444603, India Lat 20.945425° Long 77.773806° 07/12/22 04:48 PM GMT +05:30

Toilets-Dr. PDMMC, Amravati



Toilets for Disabled Dr. PDMMC, Amravati




Canteen Dr. PDMMC, Amravati




Canteen Dr. PDMMC, Amravati




Canteen- Doctor Room Dr. PDMMC, Amravati



<mark>Indian Bank</mark>




<mark>ATM- Indian Bank</mark>



RAMP



RAMP





<u> Tactile Foot Path</u>




Tactile Foot Path & Reception



<mark>E - Auto</mark>



<mark>Roads in Campus</mark>



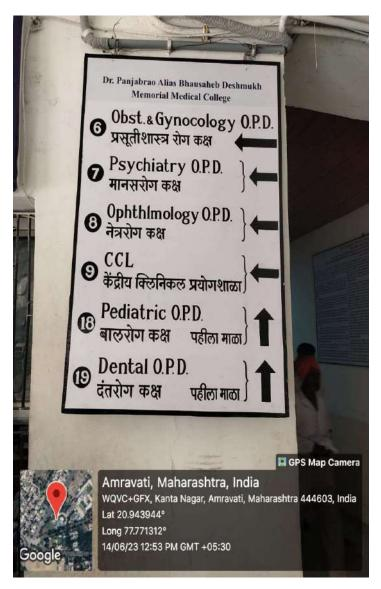
<u>Signages in Dr. PDMMC, Amravati</u>

Google



22/12/22 03:13 PM GMT +05:30


<u>Signages in Dr. PDMMC, Amravati</u>




<u>Signages in Dr. PDMMC, Amravati</u>



<u>Greenery in Campus Dr. PDMMC, Amravati</u>



Greenery in Campus Dr. PDMMC, Amravati



<u>Medicinal Plants in Herbal Garden Dr. PDMMC, Amravati</u>



Amravati, Maharashtra, India WQVF+P53, Kanta Nagar, Amravati, Maharashtra 444603, India Lat 20.944107° Long 77.773031° 01/09/22 04:25 PM

GPS Map Camera

Generators in the Campus (Alternat Source of Energy)

KOEL

KOEL

A NAG

Google

Amravati, Maharashtra, India

TRUINI

THUN

KOEL

C. marte

WQWC+GWH, Gadge Nagar, Amravati, Maharashtra 444603, India Lat 20.946081° Long 77.772842° 27/09/21 01:03 PM

KOEL

TITIL

Gee

GPS Map Camera

TITIT

THEFT THEFT


Power Station in the Campus





Amravati, Maharashtra, India WQWF+227, Kanta Nagar, Amravati, Maharashtra 444603, India Lat 20.945099° Long 77.772327° 04/10/21 03:53 PM






STP Plant



<mark>Water Purifier</mark>



Water dispensing Kiosk







Palliative Care Center

Google

श्री शिवाजी शिक्षण संस्थेदाय संवालिव डॉ. पंजाबराव देशमुख रुमृती वैद्यकिय महाविद्यालय व रोटरी क्लब ऑफ अमरावती मिडटाउनच्या सहकार्याने राटरी क्लब ऑफ अमरावती मिडटाउनच्या सहकार्याने राटरी मिडटाउन "सुरवांत" पॅलिएटिव्ह केअर सेंटर

शाती अवतग व

Journal

Rotary Club Of Amravati Midtown

GPS Map Camera

Welcome

Amravati, Maharashtra, India WQVF+P4X, Kanta Nagar, Amravati, Maharashtra 444603, India Lat 20.944254° Long 77.772827° 16/10/21 03:57 PM

Rain-water Harvesting



Shivaji Auditorium Dr. PDMMC, Amravati



Amravati, Maharashtra, India WQWF+765, Kanta Nagar, Amravati, Maharashtra 444603, India Lat 20.946359° Long 77.773274° 13/04/22 10:57 AM

GPS Map Camera

0

Shivaji Auditorium Dr. PDMMC, Amravati

oogle

GPS Map Camera

Amravati, Maharashtra, India WQWF+XGP, Kanta Nagar, Amravati, Maharashtra 444603, India Lat 20.947854° Long 77.773403° 28/11/22 04:33 PM GMT +05:30

<u>Shivaji Auditorium Dr. PDMMC, Amravati</u>

Joogle

SSOCIATION OF SURGEONS

AMRA /ATI

Dr. Ditta Cajb

Amravati, Maharashtra, India

Panchvati Square, Nagpur Rd, Radha Nagar, Gadge Nagar, Amravati, Maharashtra 444603, India Lat 20.94629° Long 77.772159° 28/11/22 04:41 PM GMT +05:30

ob Deshmukh

💽 GPS Map Camera

njabrao Alias Bha

nal Medical Colleg

INDUCTION PROGRAMME RESHER & SENIOR STUDENTS

5 Baten 2022 & Bitch 2021 0

<mark>Biogas Plant</mark>



<u>Guest House, Dr. PDMMC, Amravati</u>

